International Navigating Conditions (01/11/03)

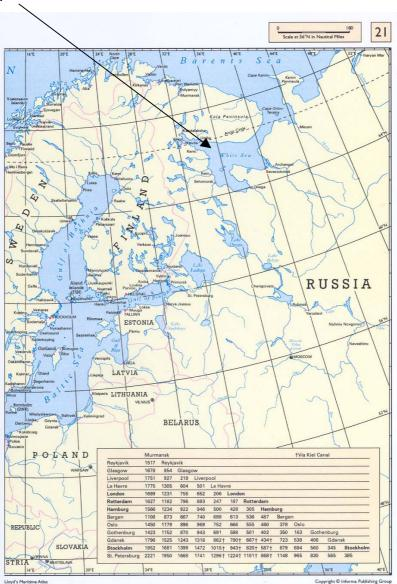
Northern Seas

Navigating Limits

Unless and to the extent otherwise agreed by the Underwriters, the vessel shall not enter, navigate or remain in the areas specified below at any time or, where applicable, between the dates specified below (both days inclusive):

Area 2 - Northern Seas

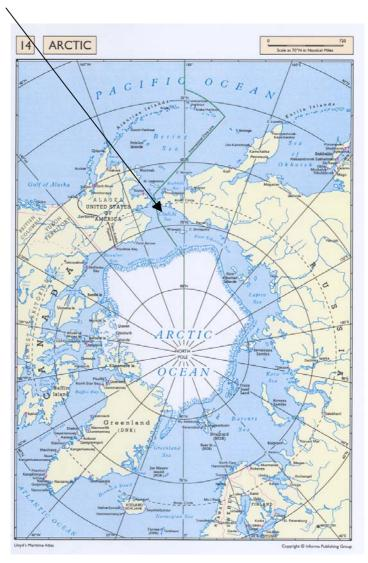
(a) White Sea



Map courtesy of Lloyd's Marine Intelligence Unit, www.lloydsmiu.com

Any conditions herein are non-binding and set out by way of guidance only. Underwriters are free to offer any conditions they deem appropriate.

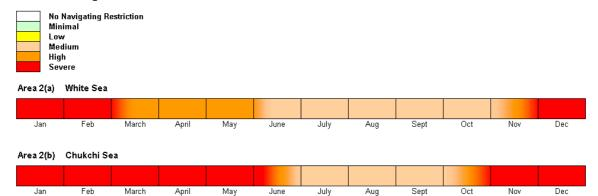




Map courtesy of Lloyd's Marine Intelligence Unit , www.lloydsmiu.com

Perceived Degree of Enhanced Risk

Perceived Degree of Enhanced Risk



n.b. Above enhanced risk indicators are based on expected seasonal conditions for this region.

Conditions Precedent to Liability and/or Express Warranties

The following conditions are available for Underwriters' use:-

- Breach of Navigating Limit Requirements Clause JH132 (31/10/2003).
- A weather forecast to be obtained prior to navigation into the restricted area.
- The vessel shall have a Russian speaking deck officer on board.
- The pilot shall have an unrestricted tonnage licence.
- The vessel shall not enter waters with a draught restriction of 7.3 meters or less.

If vessel making Transhipments:-

- Yokohama or equivalent fenders shall be used, and
- No hold harmless shall be given, and
- The vessel shall comply with all applicable recommended regulations and/or guidelines for transhipment at sea.

Underwriting Considerations

Is vessel Ice classed?

Will vessel receive Ice Breaker escort?

Primary Hazards

Ice (November to March)

Fog (worst June & July)

Reefs (depths of 4m or less)

Additional Information

Ice Maps

National Ice Centre

http://www.natice.noaa.gov

White Sea

http://www.natice.noaa.gov/pub/East_Arctic/White_Sea

Chukchi Sea

http://www.natice.noaa.gov/pub/west_arctic/Chukchi_Sea

Links

Port of Vitino

http://www.vitino.ru/eng/sail.htm

Port of Archangel

http://www.arhport.ru/eng/arhport-about.htm

Additional information, including prevailing conditions, for this region is available from members of the Joint Hull Committee – Navigating Limits Working Group